



NDIA System Engineering Conference 29 October 2013

Benjie Spencer

Director, NOAA/NWS Systems Engineering Center



NOAA Composition




















- 21,335 Staff (federal, contractor, associate)
- 435 Buildings
- 122 Weather Forecast Offices
- 13 River Forecast Centers
- 1,429 Real-Time Weather Stations
- 17 Satellites
- 8 Buoy Networks: 1042 Stations Deployed
- 19 Ships
- 14 Aircraft
- 3 Weather and Climate Research Supercomputers
- 2 Operational Supercomputers
- 13 National Marine Sanctuaries and 1 Marine National Monument
- 55 Commercial Fishery Management Plans developed by 9 Fishery Management Councils
- 286 Data Centers
- 46 Exhibit 300 IT Investments
- 71 Mission FISMA Systems
- 47 Infrastructure FISMA Systems
- Operates in all states, Puerto Rico, and Guam



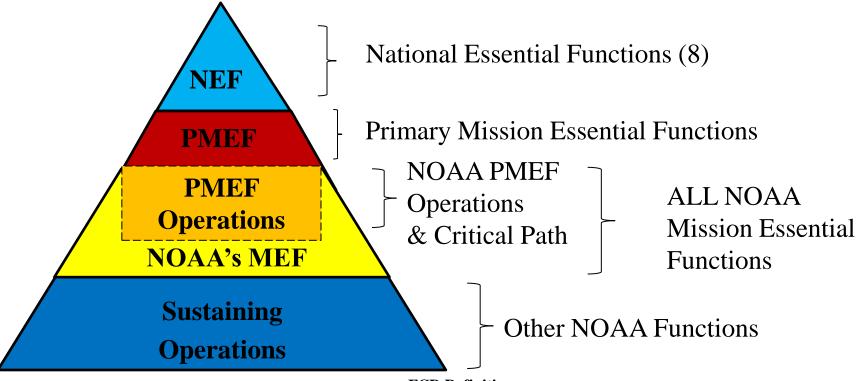


- Only two NOAA Line Offices have Systems Engineering Organizations: NWS and NESDIS
- NWS has three major areas
 - Analysis & HW Development
 - SW Development
 - Enterprise and IT Support
- NESDIS
 - This year is establishing an SE office
 - Two Divisions (SES Director)
 - Policy, Procedures, and Systems Assurance
 - Systems Architecture and Requirements





National Essential Functions (NEF)



FCD Definitions

MEFs: The limited set of department- and agency-level government functions that must be continued throughout, or resumed rapidly after, a disruption of normal activities.

PMEFs: Those department and agency Mission Essential Functions, validated by

the National Continuity Coordinator, which must be performed in order to support the performance of NEFs before, during, and in the aftermath of an emergency.

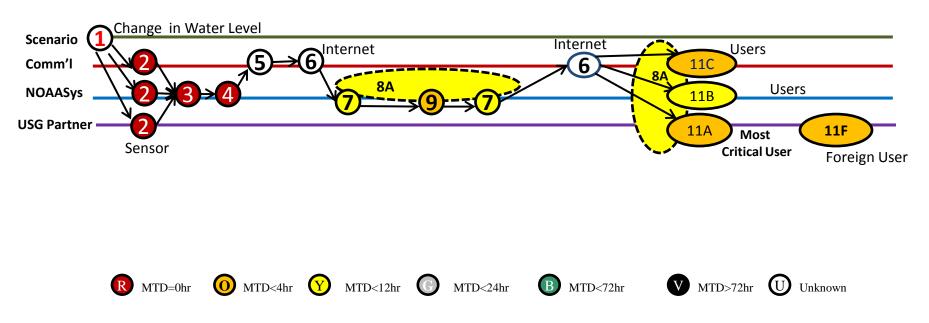
PMEFs need to be continuous or resumed within 12 hours after an event and

Maintained for up to 30 days or until normal operations can be resumed.





Transaction Analysis Map Operational Ocean Products: PORTS/NWLON -<u>Normal Operations</u>

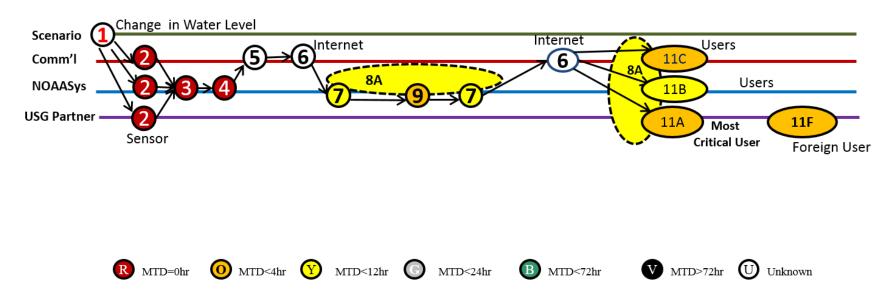


MTD: Maximum Tolerable Downtime; RTO: Recovery Time Objective; CFS: Critical Support Function; MCU: Most Critical User





Transaction Analysis Map Operational Ocean Products: PORTS/NWLON -<u>Normal Operations</u>



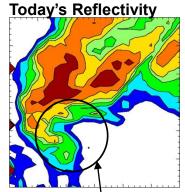
MTD: Maximum Tolerable Downtime; RTO: Recovery Time Objective; CFS: Critical Support Function; MCU: Most Critical User



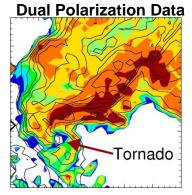


- Current radar transmits horizontal beam only
- Dual Polarization radar will transmit horizontal and vertical beams
- Provides improved detection of weather events
- Beta sites demonstrating these improvements already

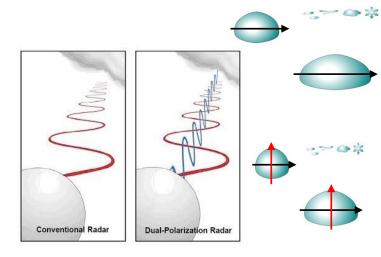
Specific Location of Tornadoes



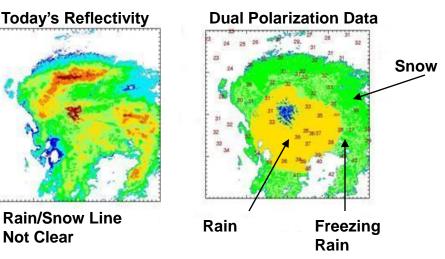
Possible Tornado Anywhere in Circle




Actual Tornado Debris Cloud



Better Rain/Snow Discrimination








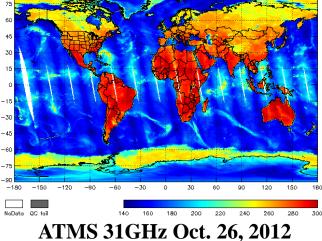
JPSS Instruments		Measurements
	<u>ATMS</u> - Advanced Technology Microwave Sounder	ATMS and CrIS together provide high vertical resolution temperature and water vapor information needed to maintain and improve forecast skill out
	<u>CrIS</u> - Cross-track Infrared Sounder	to 5 to 7 days in advance for extreme weather events, including hurricanes and severe weather outbreaks
	<u>VIIRS</u> – Visible Infrared Imaging Radiometer Suite	VIIRS provides many critical imagery products including snow/ice cover, clouds, fog, aerosols, fire, smoke plumes, vegetation health, phytoplankton abundance/chlorophyll
	OMPS - Ozone Mapping and Profiler Suite	Ozone spectrometers for monitoring ozone hole and recovery of stratospheric ozone and for UV index forecasts
	<u>CERES</u> - Clouds and the Earth's Radiant Energy System	Scanning radiometer which supports studies of Earth Radiation Budget (ERB)

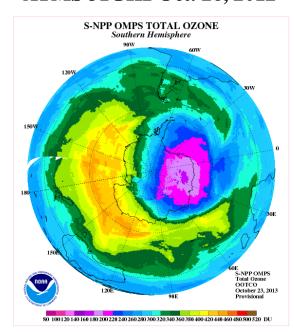


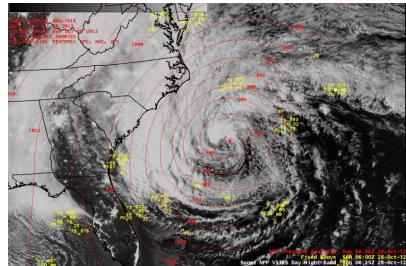
Suomi National Polar-orbiting Partnership



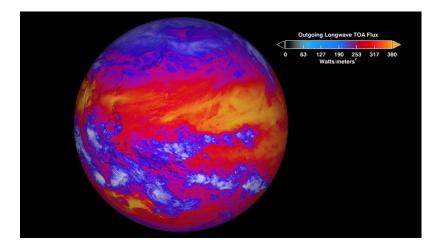








VIIRS Imagery of Hurricane Sandy OCT 28, 2012



CERES Longwave flux radiation at the top-of-atmosphere Jan 26-27, 2012





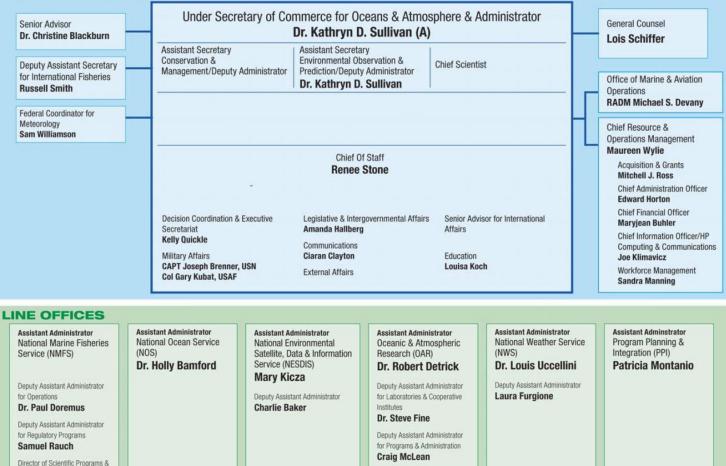
Backup





NOAA HEADQUARTERS ORGANIZATION

CORPORATE FUNCTIONS



Dr. Richard Merrick

Chief Science Advisor

NMFS ORGANIZATION - NOS ORGANIZATION

(NWS ORGANIZATION)

PPI ORGANIZATION