AAR AT CARTERS DAM


DIFFERENT APPROACHES (ONE OLD, ONE NEW)






Carters Main and Reregulation Dams







UUICON Materials Company

Dalton Quarry






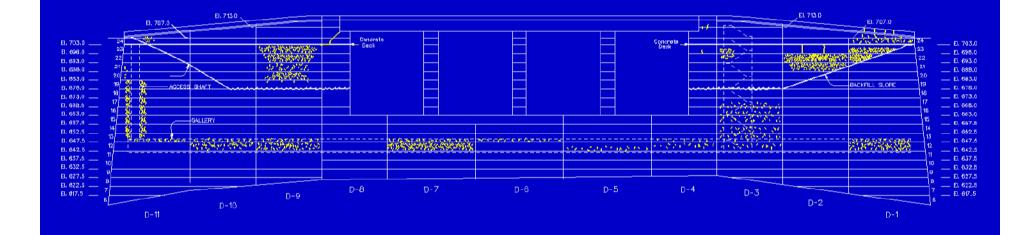












CARTERS REREGULATION DAM - UPSTREAM ELEVATION

LEGEND

SANN OBSERVED MAP GRACKING





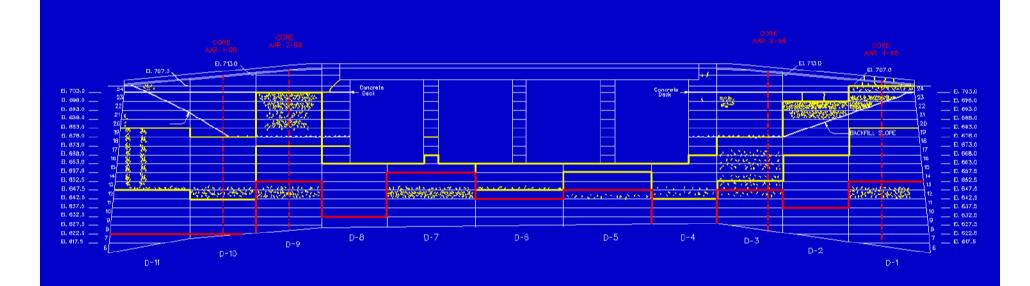
Weather <u>FAIR</u> Air 70°F to 76°F Conc 72°F to 77°F			U. S. ARMY ENGINEER DISTRICT, MOBILE									
			c	ONCRE	TE PL/	CING	DATE: APRIL 21, 1971					
		CONCI	RETE	PLAC	ED			L	OCATION			
TYP	ε	1ST SHIP	- A	1. 20125-0	2ND SHIFT RECEIVED		SHIFT	MONOD-9, LIET9				
			Z	2				PAY ITEM NO.				
GROU			~					15,11.	19, IZB			
1 ½ '' 30								TIN				
1 1 2 " 40								STARTED	COMPLETED			
	0000	00 35	3 5					1245	2026			
3'' 40		0 000	-					ELEV	TION			
6" EXT	RIOR							BOTTOM	TOP			
6" INTE	RIOR							Rock	632 5			
	R	EJECTED	MAT	ERIAL			CHA	is More	GAN INSP			
TIME	TYF	PE Q	UAN	TITY	REA	SON						
				0					INSP			
									INSP			

Ai 80 °F to 8		ONCOST		CINC CARD					
Conc 79 oF t	82°F	UNCKET	E PLA	CING CARD	DATE: May 19, 1971				
	CONCRET	E PLACE	D		L	OCATION			
	1ST SHIFT	2ND SH	IFT	3RD SHIFT	MONO D-	9. LIFT II			
TYPE	RECEIVED	RECEIV	ED.	RECEIVED					
GROUT	10	1	0	0		EM NO.			
3/4'' 3000	0	1	<	5	15 \$ 19				
1 ¹ / ₂ '' 300 0	130	1	/	(TIM	E			
1 1 2 99 4000	0		1		STARTED	COMPLETED			
3'' 3000	800	4			@1115	1625			
3'' 4000 200	0 196	1			ELEVA	TION			
6" EXTERIOR					BOTTOM	TOP			
6" INTERIOR			1		6313	6425			
R	EJECTED MA	TERIAL		CH	ARLES N	TORGAN INSF			
TIME TYP	PE QUAN	TITY	REA	SON KANOY I	Ne, DACNOI	1-71-6-0014			
1						IN SP			
1	XONE	-				INSP			

LEGEND

CARTERS REREGULATION DAM - UPSTREAM ELEVATION

				4/14/72	2/8/72									08/76	5//8/72				
															6/12/72				
			4/24/72		1/3/72		_	1/19/72		3/10/72		2/16/72		/12/72		3/6813			
El, 703.0		7 & 3/22/72	4/17/72	3/27/72			-	12/2/7/1	_	3/3/72		2/11/72			4/28/72	2/24/3		1/6612/71	EL 703.0
EL 698.0	23 3,		3/29/72	10/14/71	1/8/72	-	-					2/3/72		2/12/22	4.4272	2/14/7		10/14/71	EI. 698.0
EL 693.0	22 1 12		3/18/72		12/31/71		-	12/10/71		2/17/72	_	1/26/72	_	/4/72	-3/23/72	10/20/		9/23/71	El. 693.0
EL 688.0		/47/71	1/17/72	9/23/71	12/20/7	-	_	12/1/71		2/9/72		1/21/72		/25/72	3/15/72	10/8/7		9/11/71	21 EI. 688.0
EL 683.0	20 1 11		1/3/72	9/B/71	12/10/71			11/22/71		2/1/72		1/15/72		/12/72	3/9/72	9/30/3		B/31/71	20 EI. 683.0
EL 678.0	19 10	V 26/71 ACCESS	SHAFT 12/21/71	9/3/71	11/30/71			11/ 15/ 71		1/24/72		1/8/72		2/30/71	2/23/72	9/22/3		8/10/71	19 EI. 676.0
EI, 673,0	16 1 10	1/18/71	11/4/71	8/26/71	11/16/71			11/2/71		12/31/71		12/18/71		2/9/71	11/3/71	9/10/7	1	7/27/71	18 EI, 673.0
EI. 669.0	17 10	2/12/71	10/27/71	7/21/71	10/30/7	1		9/8/71		12/1/71		11/24/71		1/18/71	10/21/71	8/18/7		7/14/71	17 EL SER.O
EL 663.0	16 10	0/6/71	10/19/71	7/15/71	9/20/71	1		8/17/71		11/17/71		11/11/71		1/6/71	10/7/71	8/10/7		7/8/71	18 EL 683.0
EI. 657.5	15 9,	/28/71	GALLERY 1D/12/71	7/9/71	8/	27/71	7/3	22/71	11/1/3	71	9/5/	/71	10/25/7			8/3/7		6/29/71	15 EL 657.5
El. 652.5	14 5	\$/16 & 8/20/71	10/6/71	6/30/71	8/6	& B/13/71	6/1	17/71	10/15	/71	7/2	8/71	10/11/71		8/23/71	7/27/	71	6/23/71	14 El. 652.5
El, 647.5	بنائر رقا	8/9/71			74	20/74	6/4	\$/71	····	9/28/71	6/2	0/74			8/7/71	7/46/7	1	8/30/71	1.3 El. 647.5
El. 642.5	12 8/	/24/71	9/17/71	6/7/71	7/	13/71	5/1	14/71	7/2/	71	6710	1/71	B/16/71		6/22/71			6/3/71	12 EI. 642.5
EL 637.5	I)	/19771	9/2/71	5/19/71	7/	/1/ 71	5/1	5/71	67 8/	71	67.23	2771	7730 & 87	1771	•	6/29/7		5/21/71	11 El. 637.5
EL 632.5	o/ o/	/14/71	6/25/71	4/30/71	67	24/71	473	26/71	5/+/	71	4/2D &	0/4/71	7/17 & 1/3	1/71	5/18/71	6/14/7	1	5/12/71	10 El. 632.5
EL 627.5	8/4	6 8/9/71	8/20/71	4/21/71			47	13/71	5/28	/71	4718	3/ 71	77171		4/16/71	6/2/71		5/7/71	9 El. 632.5
El. 622.5	7.	/20/71	6/25/71												4	78/71 6/26/3	71	4/28/71	EI. 622.5
El. 517.5 7	6.	/16/71				D-8	C	D-7	D-	6	0	-5	D-4		D-3		5/20/7	4/9/71	7 EI. 517.5
6	5/26/71			D-9											0-0	D-2		4/2	/71 6 61. 617.8
			D-10													D-2			
		0-11																D-1	

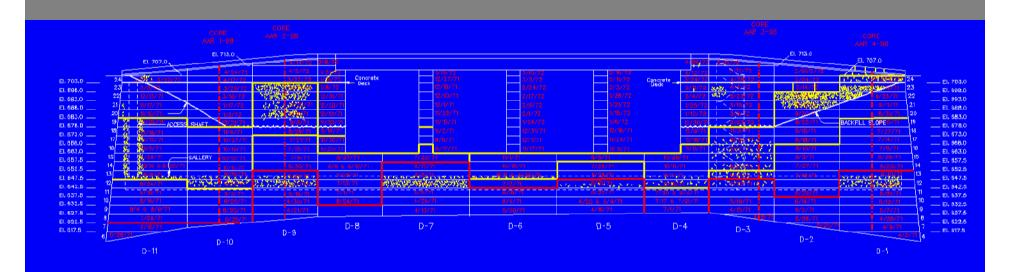


CARTERS REREGULATION DAM - UPSTREAM ELEVATION

LEGEND


ost ichanaa. Aá

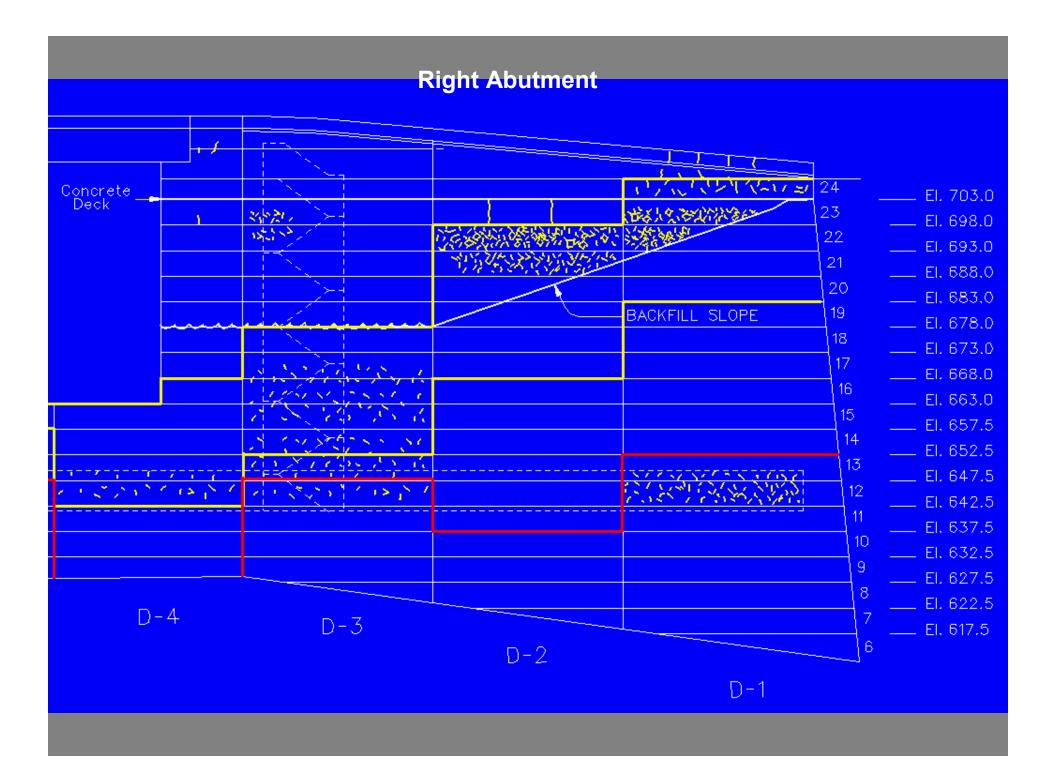
SANN OBSERVED MAP GRACKING

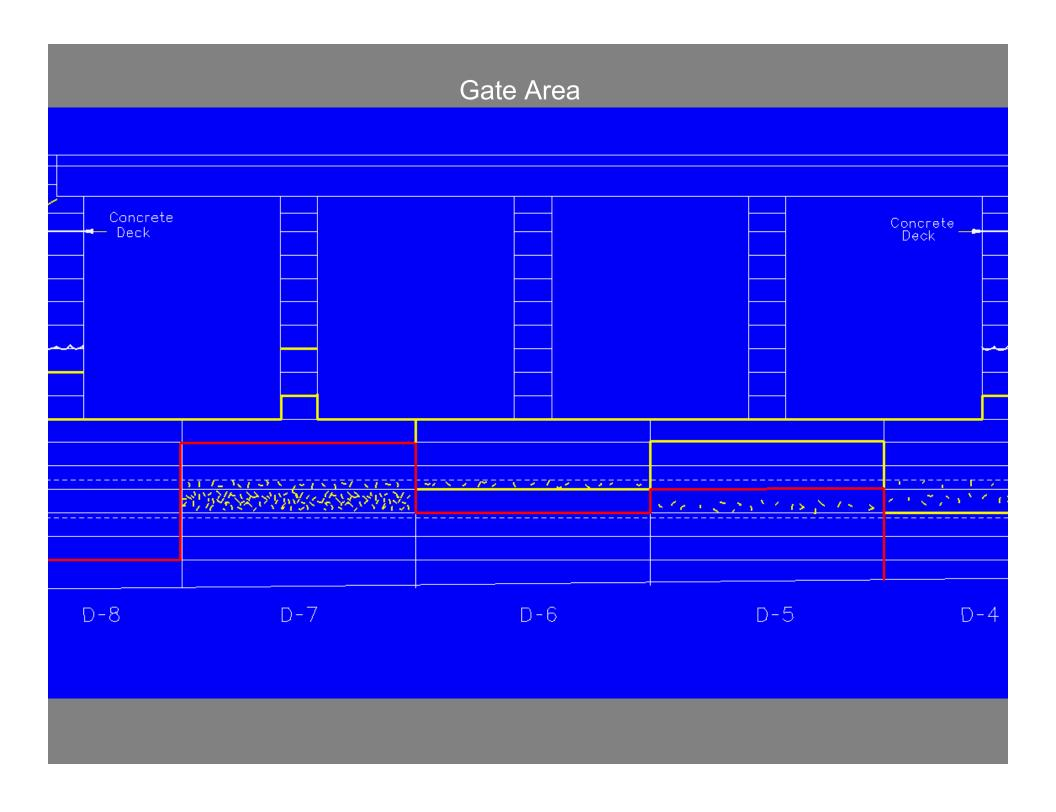


CARTERS REREGULATION DAM - UPSTREAM ELEVATION










Lidar Survey





Lidar Survey

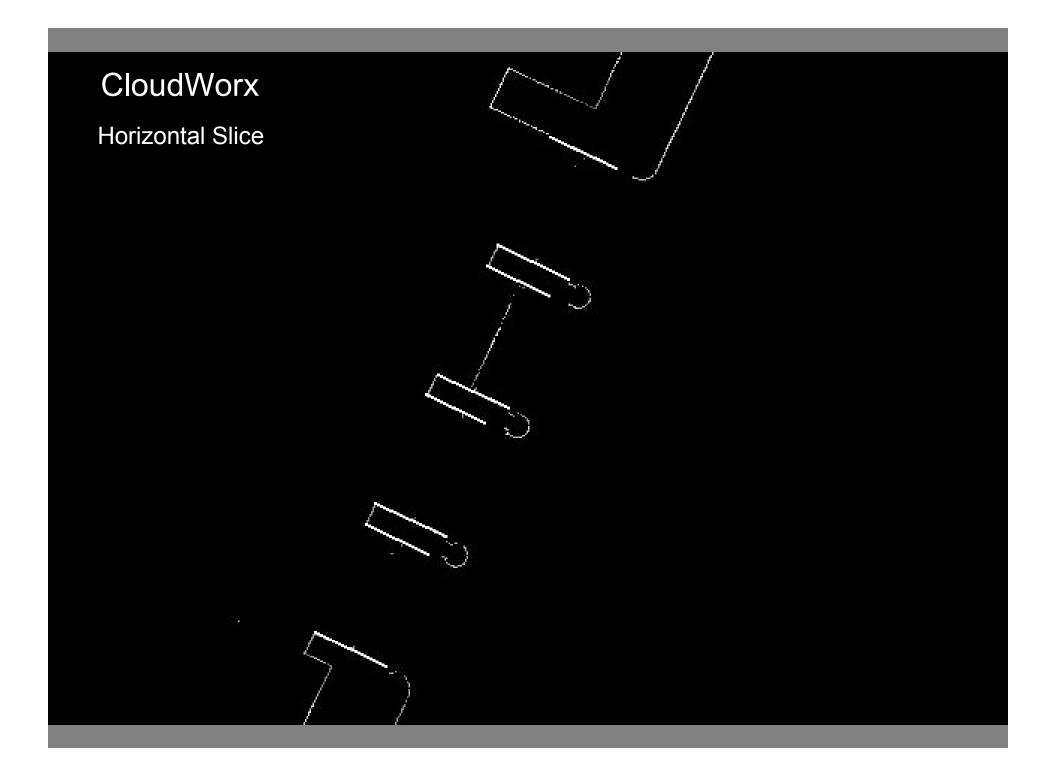


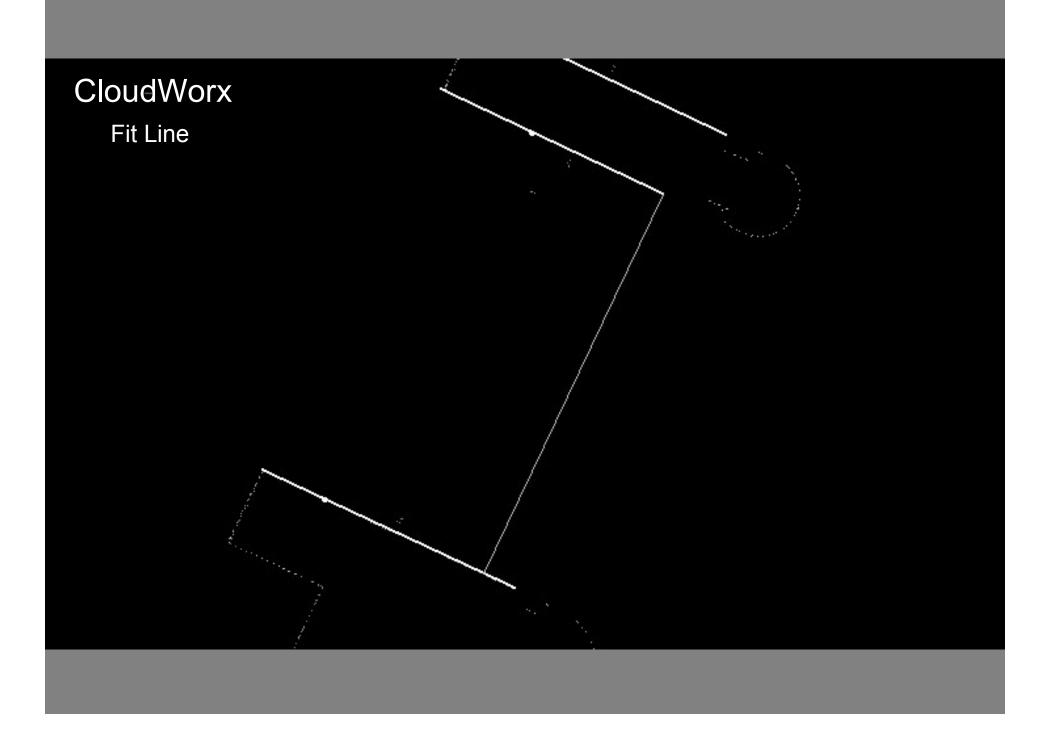
Cyclone oblique view




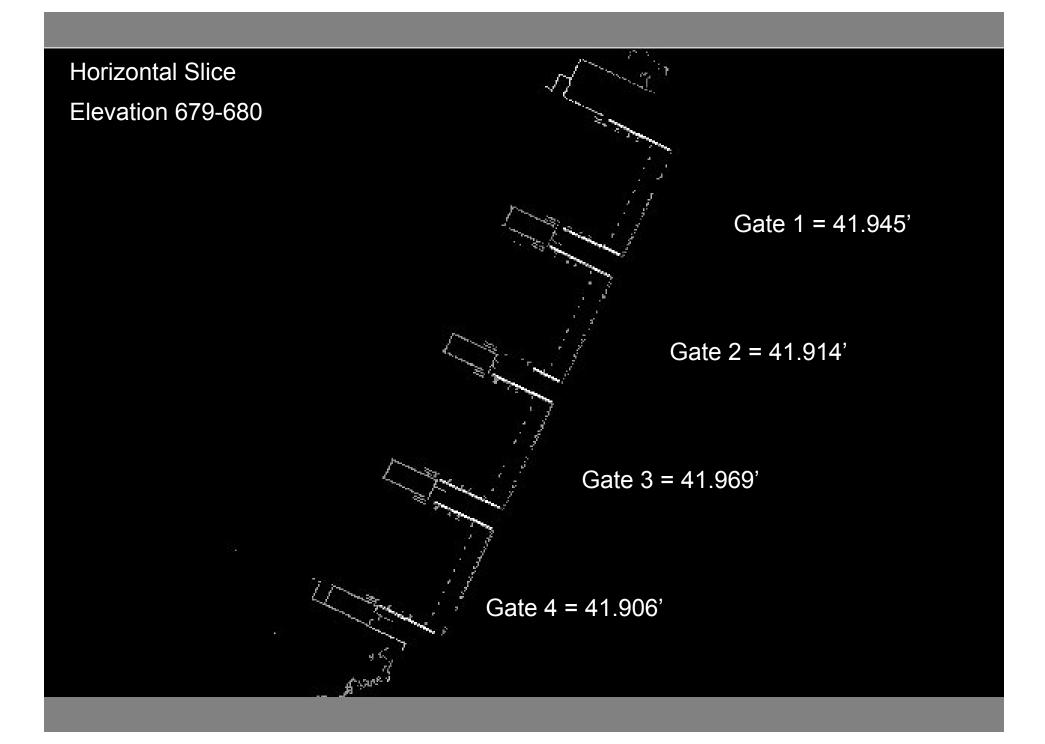


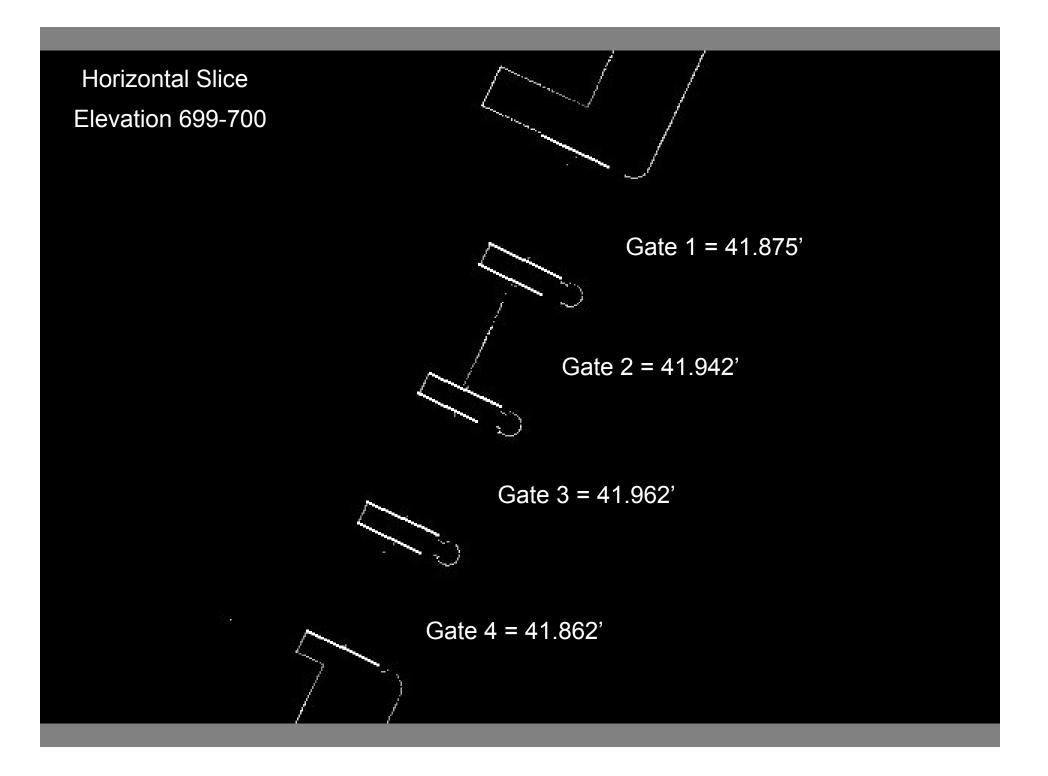







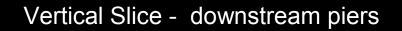








CloudWorx Vertical Slice . An Los damage of the second and test





		.]	
[C D D Honore D		+1.924	
		41.881 41.896	
		41.876	
	inder of the	化透射器 表示来在我们还在意外的问题,这些话,可是不是	
an a	\$2 17	₩ ₩ ₩ ₩ ₩ 41.867 ₩ ₩ ₩	
· · ·			
		41.885	
		41.892	
		41.893	
		41.911	
		41.311	

