

Water Management in Iraq

Capability and Marsh Restoration

Fauwaz Hanbali August 3, 2005





Iraq Ministry of Water Resources (MoWR)

- Rehabilitation and reconstruction of water management infrastructure.
- International donor and capacity building programs.
- Evaluation of available water resources, utilization, and management.
- □ USAID-sponsored Iraq Marshland Restoration Project (IMRP).





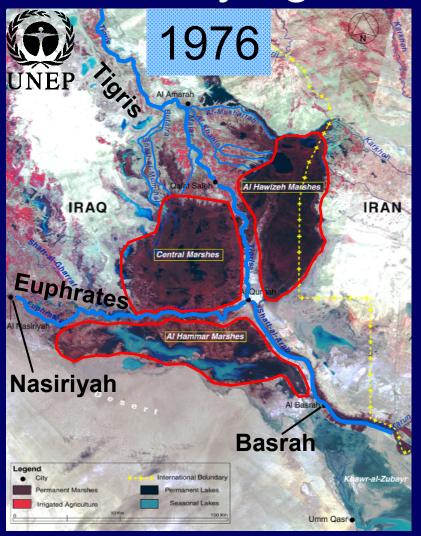
Tigris-Euphrates River Basin

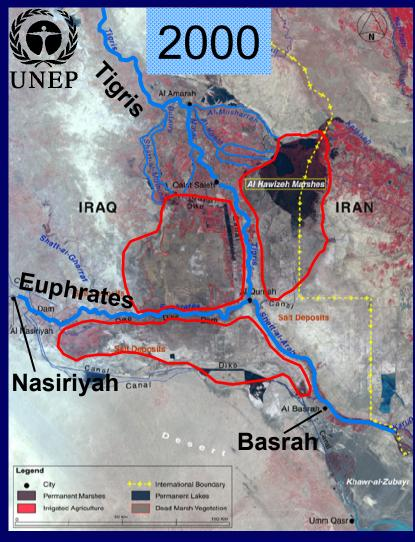
- □ Euphrates Basin
 Thirty-two BCM; 95%
 Turkey, 5% Syria.
- □ Tigris Basin
 Fifty BCM; 20 BCM Turkey, 30 BCM tributaries.
- □ System storageTurkey 90 BCM; Syria 14 BCM; Iraq 110 BCM.
- Utilization Iraq – 90% used for irrigation.





Drying of the Marshes







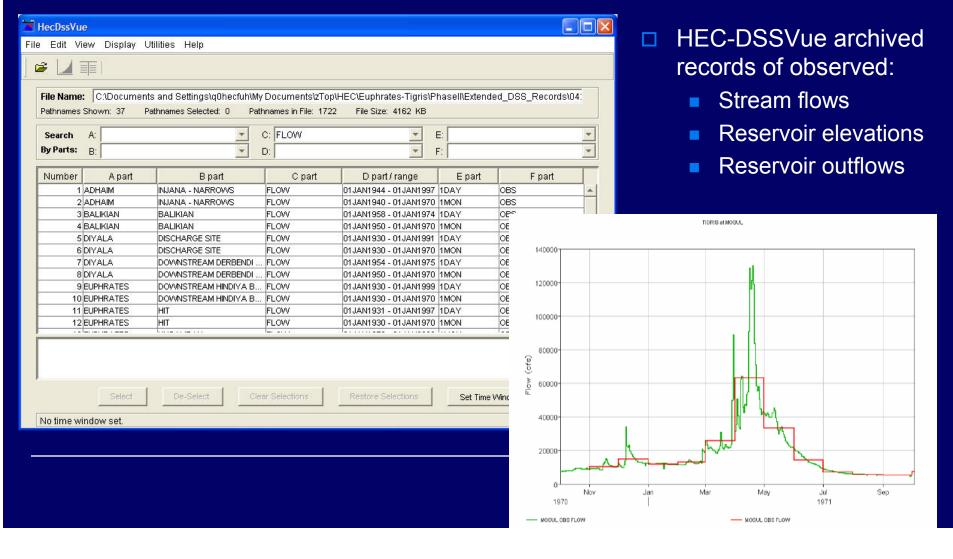
Restoration and Capacity Building support – Flow Data

- Reconstruct streamflow data for gages.
 - Retrieve historic archives through mid-70's.
 - Fill in missing, add new data through 2004.
 - QA/QC and place in HEC-DSS database.
- Develop scenario data sets.
 - Logic for headwater and local inflow to model.
 - Unimpaired (essentially 1930 system status).
 - Present development (2004).
 - A likely future scenario circa 2030+-.

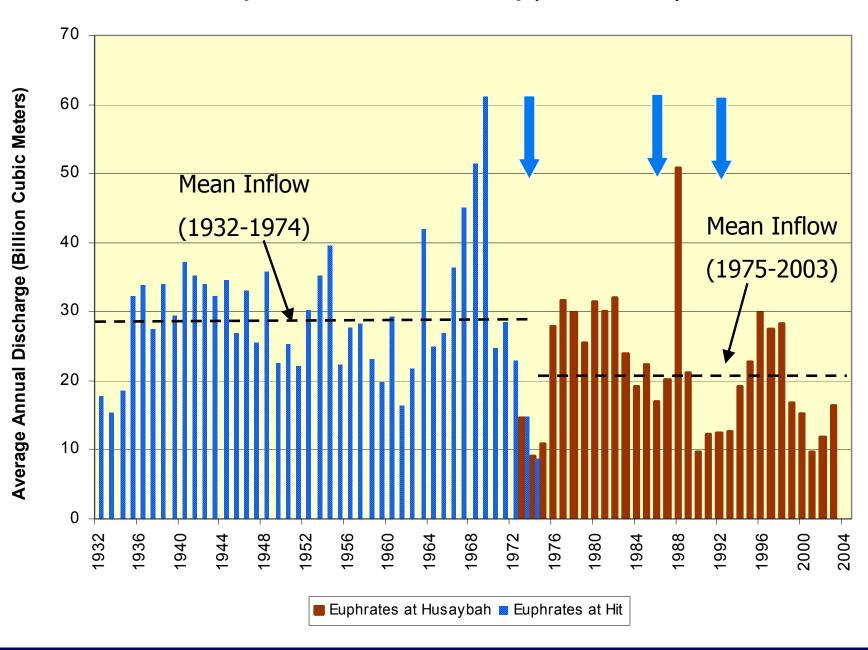


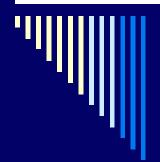


Tigris-Euphrates Database



Euphrates Inflow to Iraq (1932-2003)



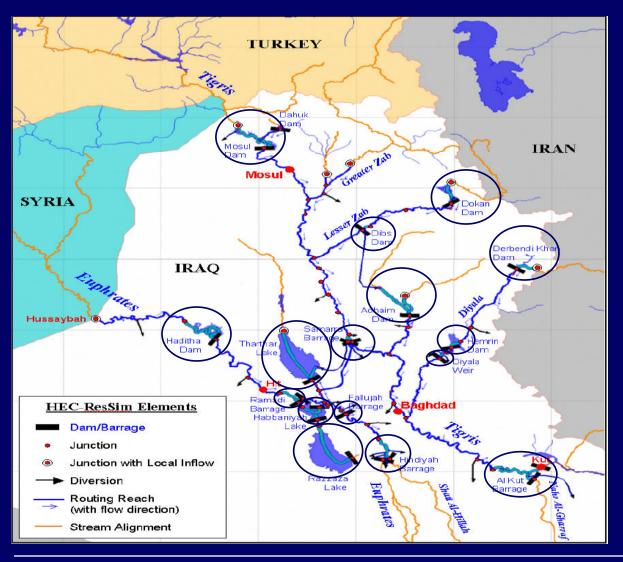


Restoration and Capacity Building Reservoir Simulation Model

- Model development in partnership with Iraq Ministry for Water Resources (MoWR)
- HEC-ResSim Reservoir System Analysis software
- Rule-based, multi-purpose, seasonal reservoir operation
- Complex network of interconnected reservoirs, river reaches, and control points
- Scenario simulations
- Train/transfer model development and application skills to Iraqi engineers



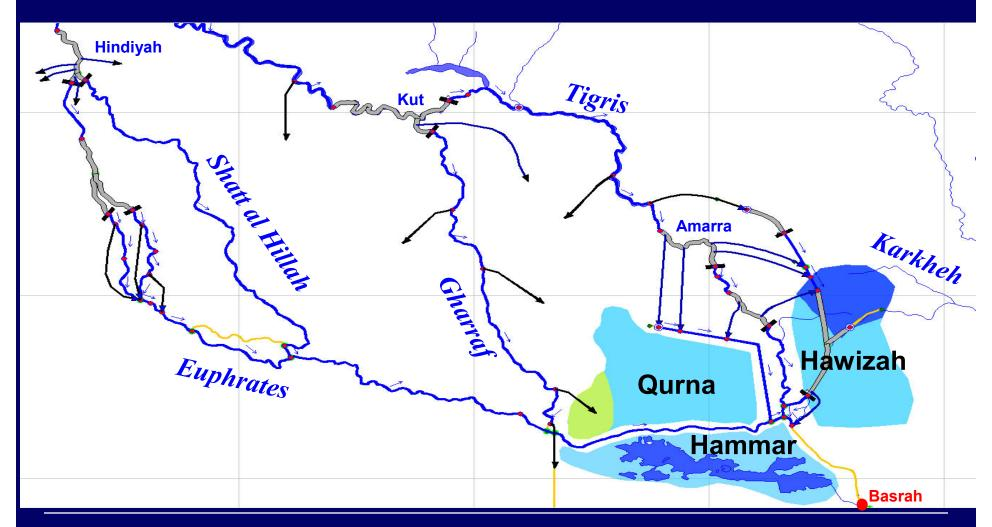
Reservoir Simulation Model

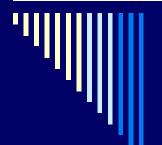


- Major Dams
- Off-stream storage reservoirs
- Low-head diversion structures "Barrages"
- □ Irrigation Diversions
- Delivery points to the Marshes



Lower Basin

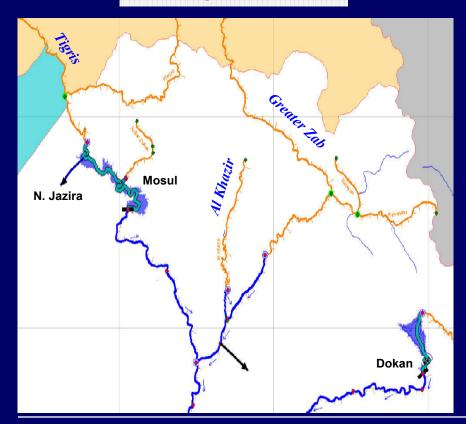


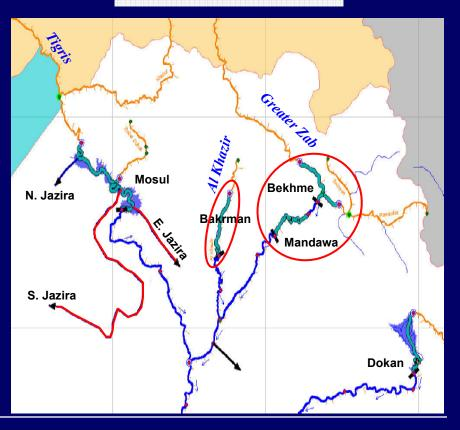


Future Development

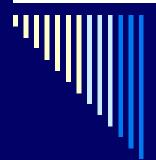
Existing Conditions

Future Conditions





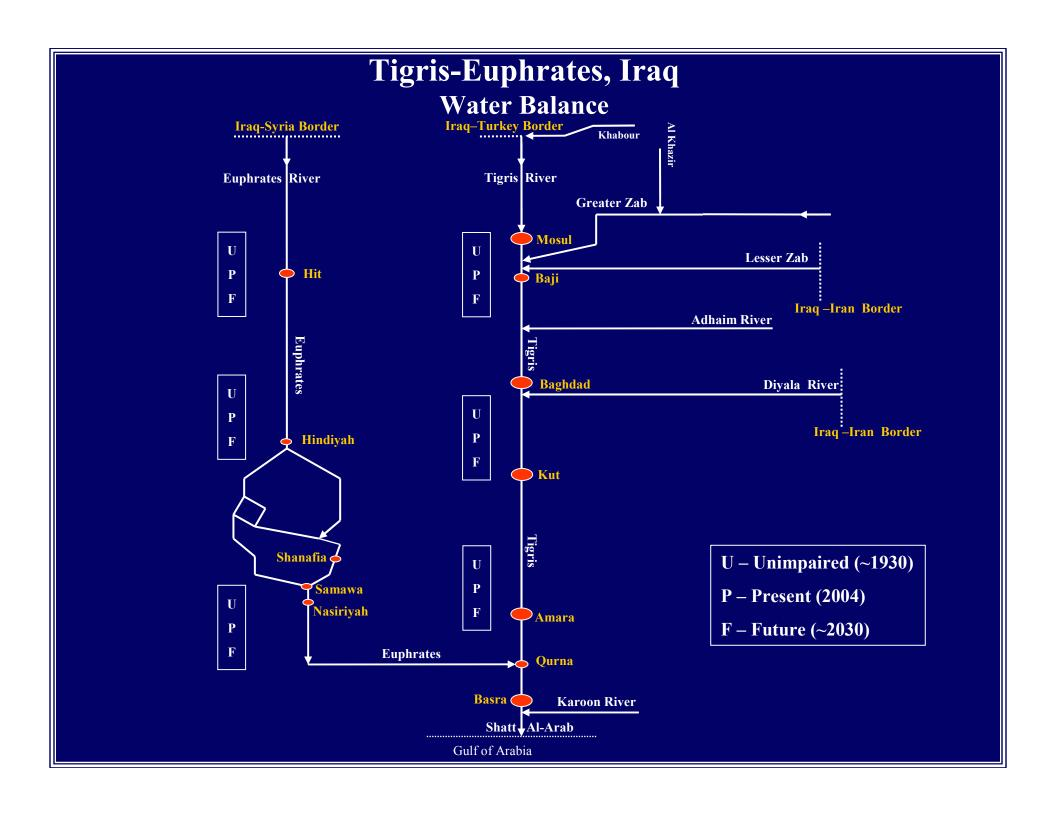





Modeling Scenarios

- Unimpaired (1930 level of development)
 - Simulate river system with regulation and depletion effects of projects that only existed in 1930
- Impaired (2004 level of development)
 - Simulate river system with regulation and depletion effects of projects that currently exist in 2004
- Impaired (2030 level of development)
 - Simulate river system with regulation and depletion and including Marsh flow demand – effects of future projects that will exist in 2030



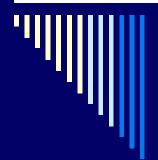




Capacity Building Activities

- USACE ERDC led project, PCO sponsored.
- On-site, in US/Europe, study tours.
- Management-level training and tours.
- Technical training.
 - GIS, dam safety, water management.
 - Stream gaging.
 - HEC models.
- International professional and interagency relationship building.

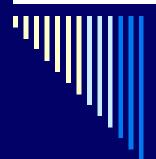




HEC Key Activities

- Prepare standardized flow data sets.
- Perform ResSim scenario simulations.
- Conduct capacity building training under USACE and USAID programs.
- Transfer data and models to MoWR.
- Assist MoWR, USAID in further studies.





HEC Points of Contact

- □ Darryl Davis, Director darryl.w.davis@usace.army.mil
- Matt McPherson, Senior Hydraulic Engineer <u>matthew.m.mcpherson@usace.army.mil</u>
- □ Fauwaz Hanbali, Hydraulic Engineer fauwaz.u.hanbali@usace.army.mil









