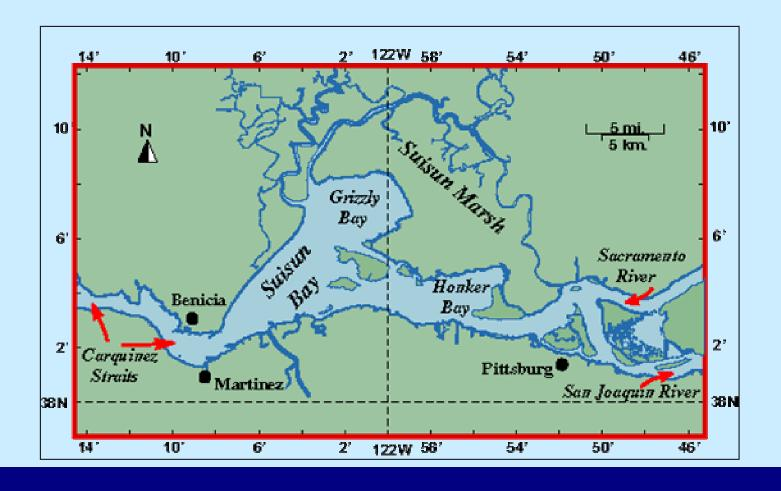
Branchbox Breakwater Design at Pickleweed Trail, Martinez, CA



Pickleweed Trail, Martinez, CA





- Part of the MartinezRegional Shoreline Parks
- Wetlands next to demo site

- **❖**Land managed by the East Bay Regional Parks District (EBRPD)
- Full public access





- Erosion probably caused by tidal currents and waves (wind and boat)
- Natural shoreline consists mostly of mudflat to berm of bay mud covered by vegetation
- Failure mechanism appears to be slumping and removal of berm by waves and currents





Erosion at the Pickleweed Trail



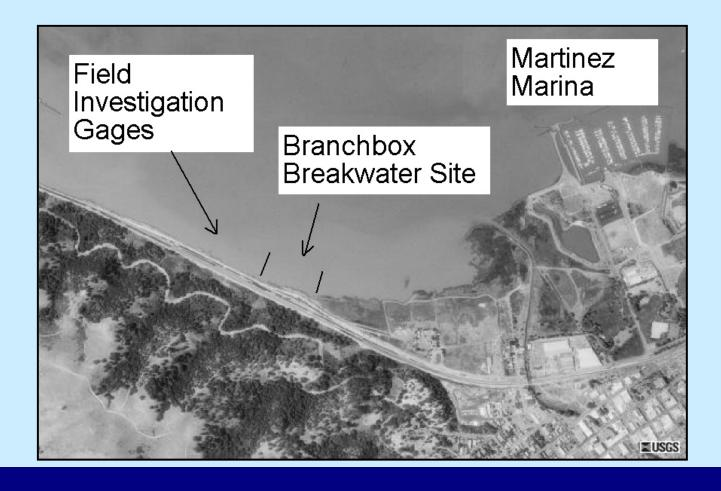
2002



2000



Pickleweed Trail Shoreline



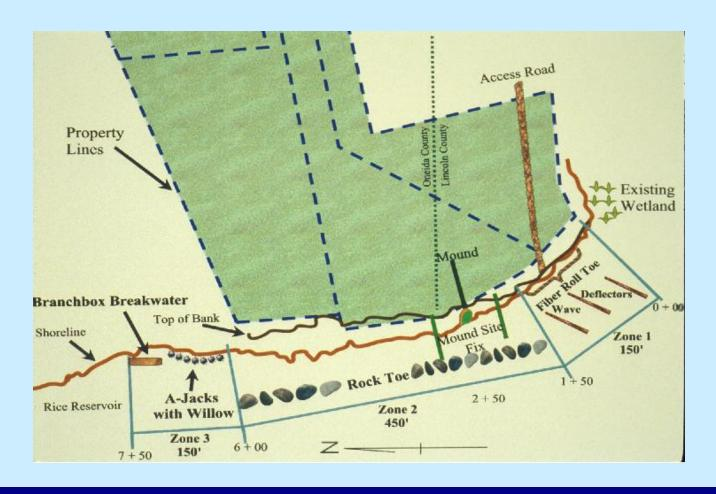


Field Investigations Shoreline Erosion Control Alternatives





WVIC, Rice Reservoir





Branchbox Breakwater Rice Reservoir







Georgiana Slough





Branchbox Breakwater Georgiana Slough









Slab Bundles Ohio River







Project History

APR 2000 – Initial meetings, site visit, and submittal

NOV 2000 – Presentation at Pacific Rim Workshop

DEC 2000 thru JUL 2002 – Period of limited activity and Funding

AUG 2002 to present – Developing design scheme



LOCAL INTEREST

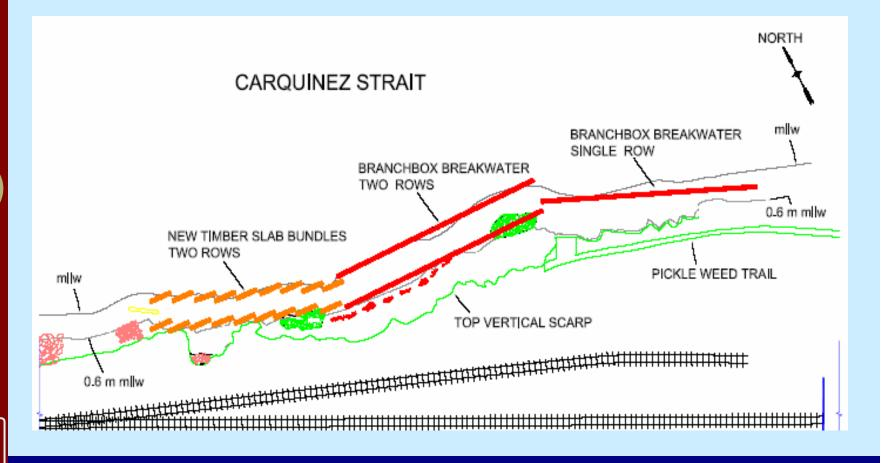
East Bay Regional Park District (EBRPD)

Coastal Sediment Management Workgroup (CSMW)

Bay Conservation & Development Commission (BCDC)



Proposed Design for Pickleweed Trail





Questions

